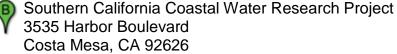
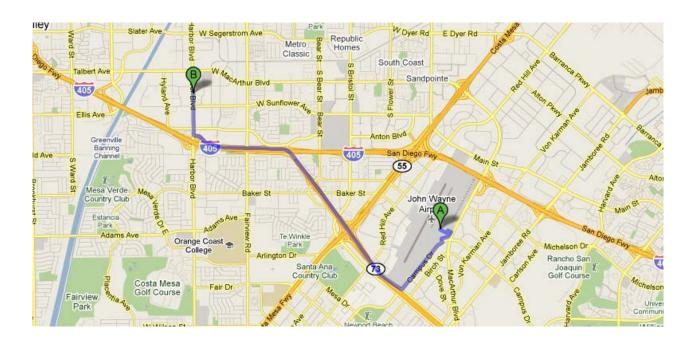
## Driving directions to SCCWRP from John Wayne Airport 5.3 mi – about 11 mins

Airport: John Wayne Airport-orange County California 92626 (949) 252-5183	
1. Head southeast on S Airport Way	472 ft
2. Turn left to stay on S Airport Way	220 ft
3. Take the 1st right to stay on S Airport Way	266 ft
4. Take the 1st right toward Campus Dr	0.2 mi
5. Turn <b>right</b> at <b>Campus Dr</b>	0.8 mi
6. Take the 1st <b>right</b> onto <b>N Bristol St</b>	472 ft
7. Slight left to merge onto CA-73 N	2.0 mi
8. Take exit 18A for I-405 N toward Long Beach	0.3 mi
9. Keep right at the fork, follow signs for Harbor Blvd	1.0 mi
10. Turn <b>right</b> at <b>Harbor Blvd</b>	0.6 mi
11. Make a U-turn at W Lake Center Dr Destination will be on the right	499 ft
Southern California Coastal Water Research Project	

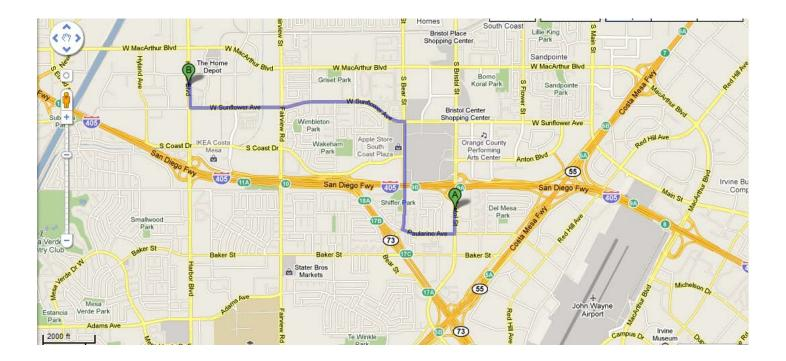




## Driving directions to Southern California Coastal Water Research Project from the Hotel Hanford

<ul> <li>Hotel Hanford The</li> <li>3131 Bristol Street</li> <li>Costa Mesa, CA 92626-3037</li> <li>(714) 557-3000</li> </ul>	
<ol> <li>Head south on Bristol St toward Paularino Ave</li> </ol>	0.2 mi
2. Take the 2nd <b>right</b> onto <b>Paularino Ave</b>	0.4 mi
3. Turn <b>right</b> at <b>Bear St</b>	0.8 mi
4. Turn left at W Sunflower Ave	1.6 mi
5. Turn <b>right</b> at <b>Harbor Blvd</b>	0.2 mi
<ol> <li>Make a U-turn at W Lake Center Dr Destination will be on the right</li> </ol>	499 ft
Southern California Coastal Water Res	search Project

Southern California Coastal Water Research Project
 3535 Harbor Boulevard
 Costa Mesa, CA 92626



## Driving directions to the Crow Bar & Kitchen from SCCWRP

Y a	Southern California Coastal Water Research Project 3535 Harbor Boulevard Costa Mesa, CA 92626 714) 755-3200	
1. H	lead south on Harbor Blvd toward W Sunflower Ave	0.6 mi
2. T	Take the ramp onto I-405 S	0.9 mi
3. T	Take exit 10 to merge onto CA-73 S toward San Diego	4.1 mi
	Take exit <b>14A</b> to merge onto <b>MacArthur Blvd</b> toward Newport Beach	2.3 mi
5. C	Continue straight to stay on MacArthur Blvd	0.3 mi
6. T	Furn <b>right</b> at <b>San Miguel Dr</b>	341 ft
7. T	Furn left at Avocado Ave	0.5 mi
8. T	Furn <b>right</b> to stay on <b>Avocado Ave</b>	92 ft
-	Take the 1st <b>left</b> onto <b>CA-1 S</b> Destination will be on the right	489 ft

the crow bar & kitchen 2325 East Coast Highway Corona Del Mar, CA 92625

